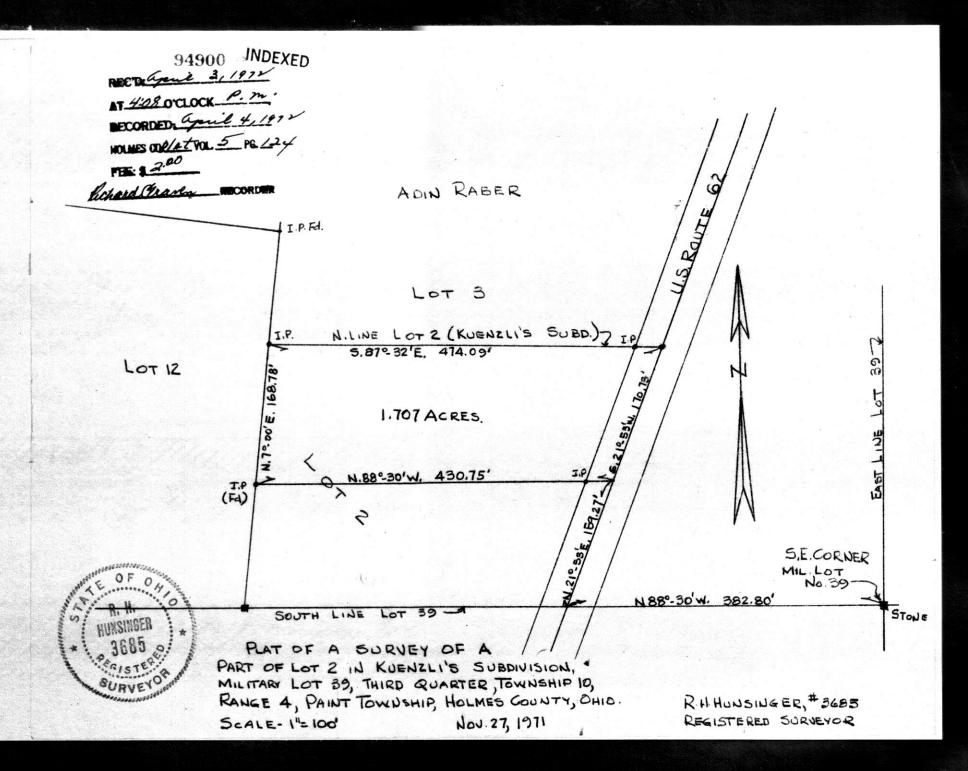
3240 Shelly Blvd. Wooster, Ohio 44691

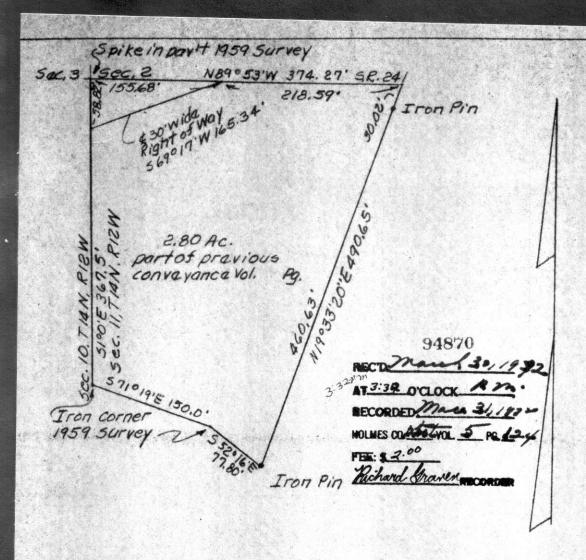


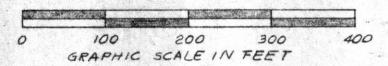
Land Surveying Telephone 345-7785

ROBERT STROUSE SURVEY N. W. QTR. SECTION 1 TOWNSHIP 8 RANGE 9 RICHLAND TOWNSHIP IRON PIN FD. IN HOLMES COUNTY, OHIO COMPLETED 3/18/1972 é co. RD. #50 N.W. COR. N.W. QTR. SEC. #1 T-8 R-9 5 84°23'8 516.65' KNORTWF. 470.25 RichlandTwp RICHLAND TWP. 0.1045 To James Dial 4 8 Dine O Pin Set Pareck Pin Fd. StoneFd Scale 1": 200" o 4.76 AS 94865 march 30, 1972 MOLMES COLD/4 TVOL 5 PC/24 DSpring House FEE: \$ 2.00 Pachard Gravemacorden I CERTIFY THIS SURVEY TO BE CORRECT TO THE BEST OF MY KNOWLEDGE AND BELIEF. SIGNED WILLIAM T. BURKEY REGISTERED SURVEYOR #5407

STATE OF OHIO









PLAT OF A SURVEY FOR
ELI YODER
Situated in Salt Creak Township,
Holmas County, & State of Ohio.
Known as part of the Northwast part of Section II,
Township 14 North, & Range
12 West.
Robert L. Kasner
Registered Surveyor #5193

