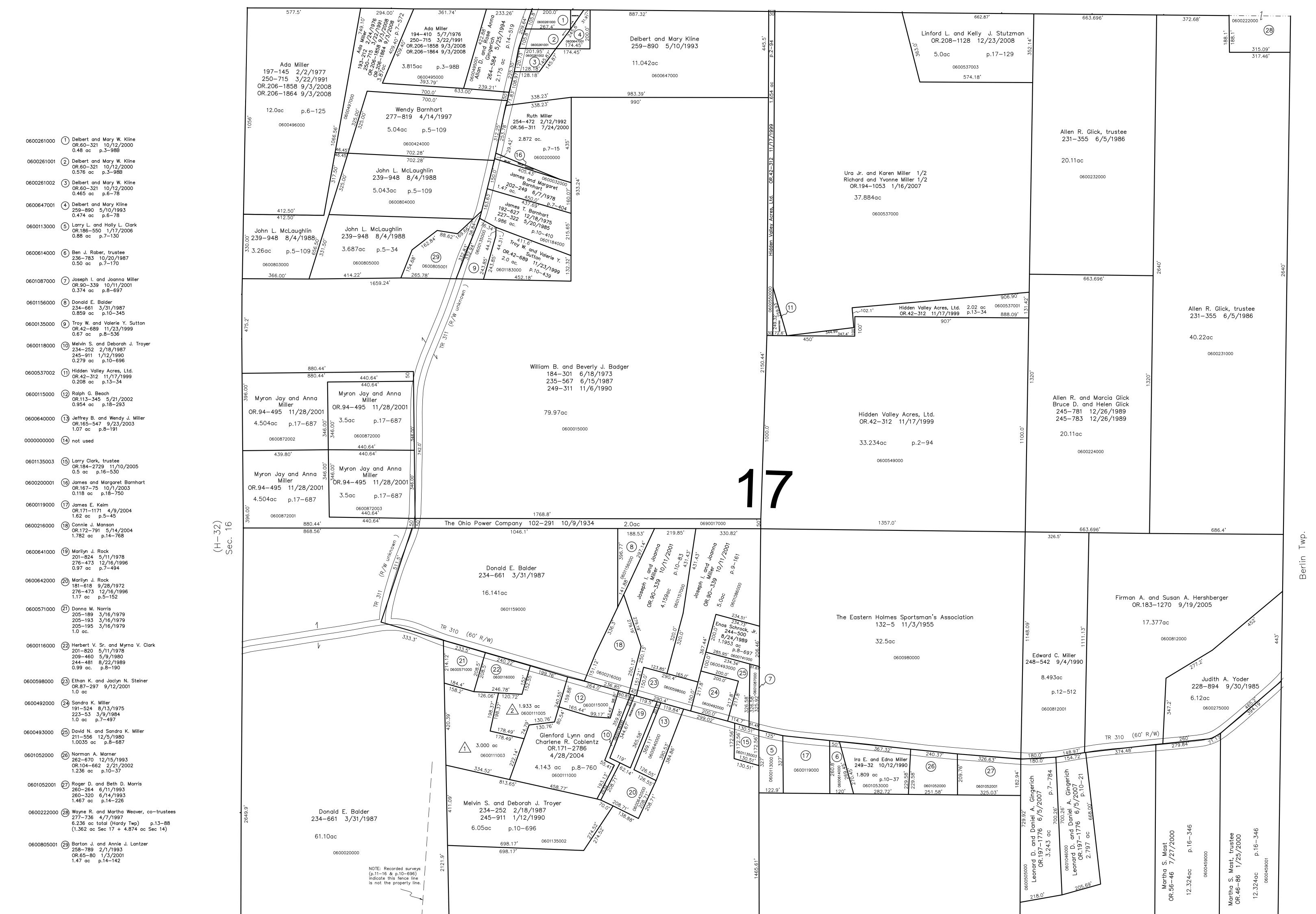
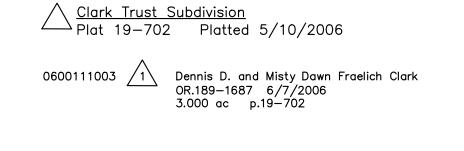
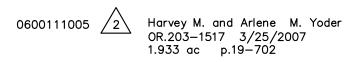
(H-38) Sec. 14

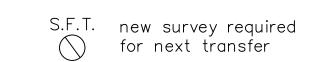


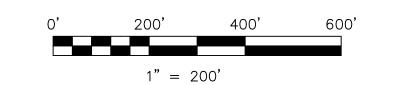
,ct fx0f	Larry L. and Holly L. Clark OR.186-550 1/17/2006 45.701ac p.17-748 0601135000	Ben J. Raber, trustee 236—783 10/20/1987 40.0ac 0600613000	Ivan J. and Frances J. Miller 230–893 4/17/1986 18.96ac 0601047000	1596.54'	1682.35' 1944.13'
1100.88'	. 1550.14'		702.24'	330.83'	296.08'

(H-36) Sec. 24









LET IT BE KNOWN, THIS MAP HAS BEEN PREPARED AS A REFERENCE GUIDE TO PROPERTY OWNERSHIP. WE BELIEVE THIS INFORMATION TO BE CORRECT AND CURRENT, HOWEVER IT IS NOT INTENDED FOR ANY LEGAL USE, WHETHER IT BE IN SALES, TRANSFERS, TRADES, LEASES OF ANY TYPE, ETC., AND DO NOT ACCEPT RESPONSIBILITY FOR ERRORS OF ANY NATURE OR OMISSIONS CONTAINED HEREIN.

Last Revision: 12/23/2008

T-9, R-6, Section 17 HARDY TWP. HOLMES COUNTY, OHIO

